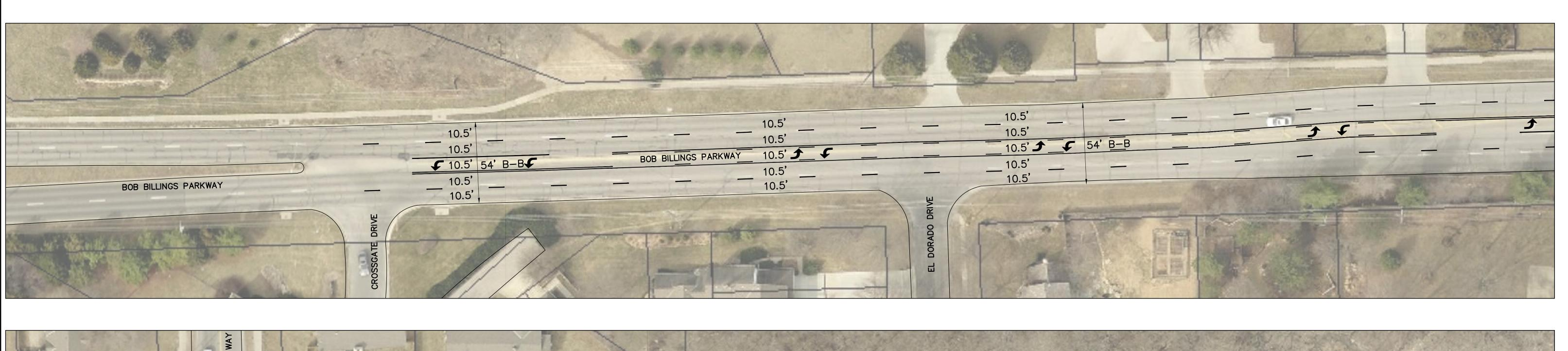
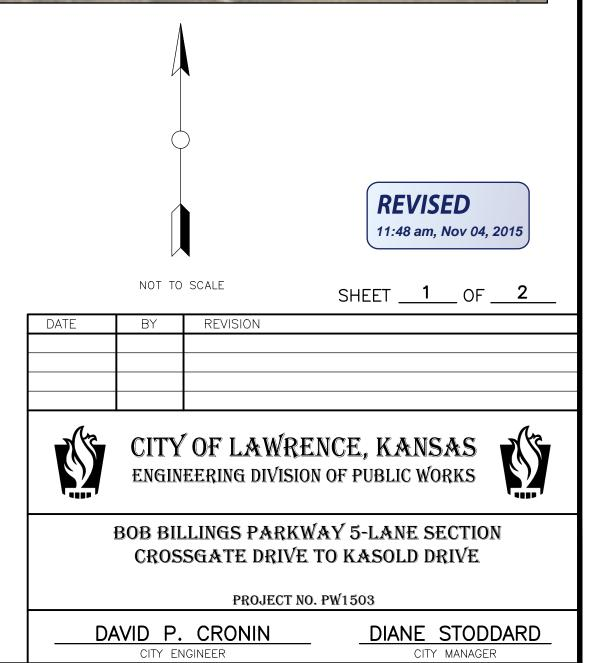
## BOB BILLINGS PARKWAY 5-LANE SECTION CROSSGATE DRIVE TO KASOLD DRIVE CONCEPT PLAN




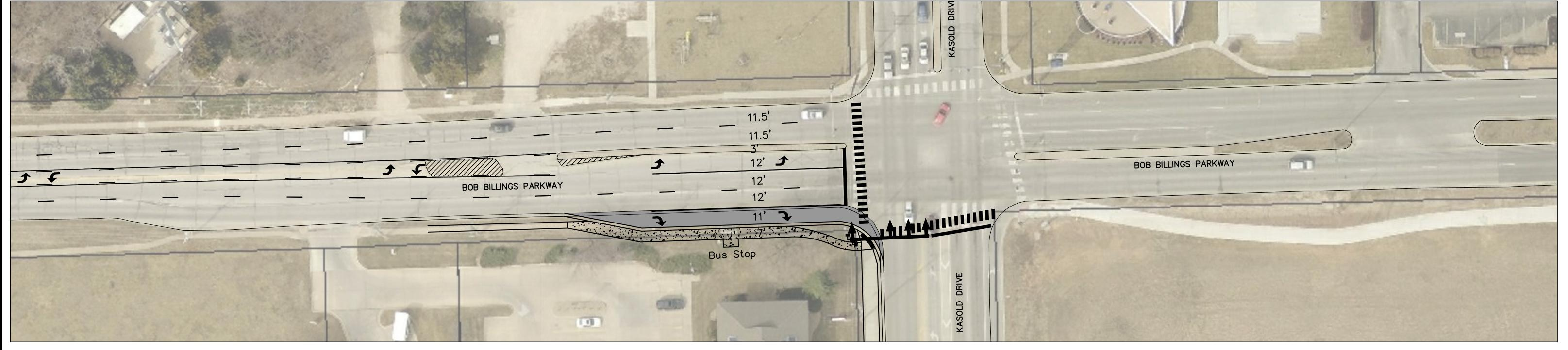






# BOB BILLINGS PARKWAY 5-LANE SECTION CROSSGATE DRIVE TO KASOLD DRIVE CONCEPT PLAN





Bob Billings Pkwy Mill & Overlay Estimate

Milling, Patching, Paving, \$ 1,000,000.00 Pavment Markings

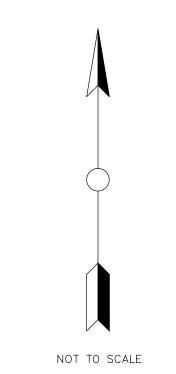
Total: \$ 1,000,000.00

Bob Billings Pkwy & Kasold Bus Turn Out Estimate

MEDIAN REMOVED

Pavement Widening, Sidewalk Relocation, Bus Stop Relocation \$ 75,000.00

Total: \$ 75,000.00



REVISED

11:48 am, Nov 04, 2015

SHEET 2 OF 2

DATE BY REVISION


CITY OF LAWRENCE, KANSAS ENGINEERING DIVISION OF PUBLIC WORKS

BOB BILLINGS PARKWAY 5-LANE SECTION CROSSGATE DRIVE TO KASOLD DRIVE

PROJECT NO. PW1503

DAVID P. CRONINDIANE STODDARDCITY ENGINEERCITY MANAGER

### BOB BILLINGS & STONE MEADOWS DRIVE TRAFFIC SIGNAL INSTALLATION CONCEPT PLAN



Stone Meadows Drive Traffic Signal Estimate

Traffic Signal, Pavement Widening, 300,000.00 Sidewalk Relocation

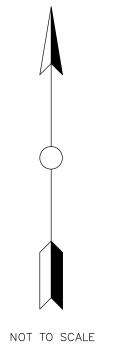
> Total: \$ 300,000.00

#### NOTES:

REVISED 11:48 am, Nov 04, 2015

1. SIDEWALK TO BE INSTALLED ON THE SOUTH SIDE OF BOB BILLINGS PARKWAY.

2. STONE MEADOWS DRIVE WILL NEED WIDENED TO BUILD A RIGHT TURN LANE. SIDEWALK ON THE WEST SIDE OF THE STREET WILL NEED MOVED AS WELL. NEW SIDEWALK WILL BE 6 FEET WIDE AND WILL BE ADJACENT TO THE BACK OF CURB.



REVISION	
·	DATE
SHEET <u>1</u> OF <u>1</u>	DATE

ENGINEERING DIVISION OF PUBLIC WORKS BOB BILLINGS & STONE MEADOWS DRIVE

TRAFFIC SIGNAL INSTALLATION

PROJECT NO. PW1503

DIANE STODDARD

CITY MANAGER

DAVID P. CRONIN
CITY ENGINEER

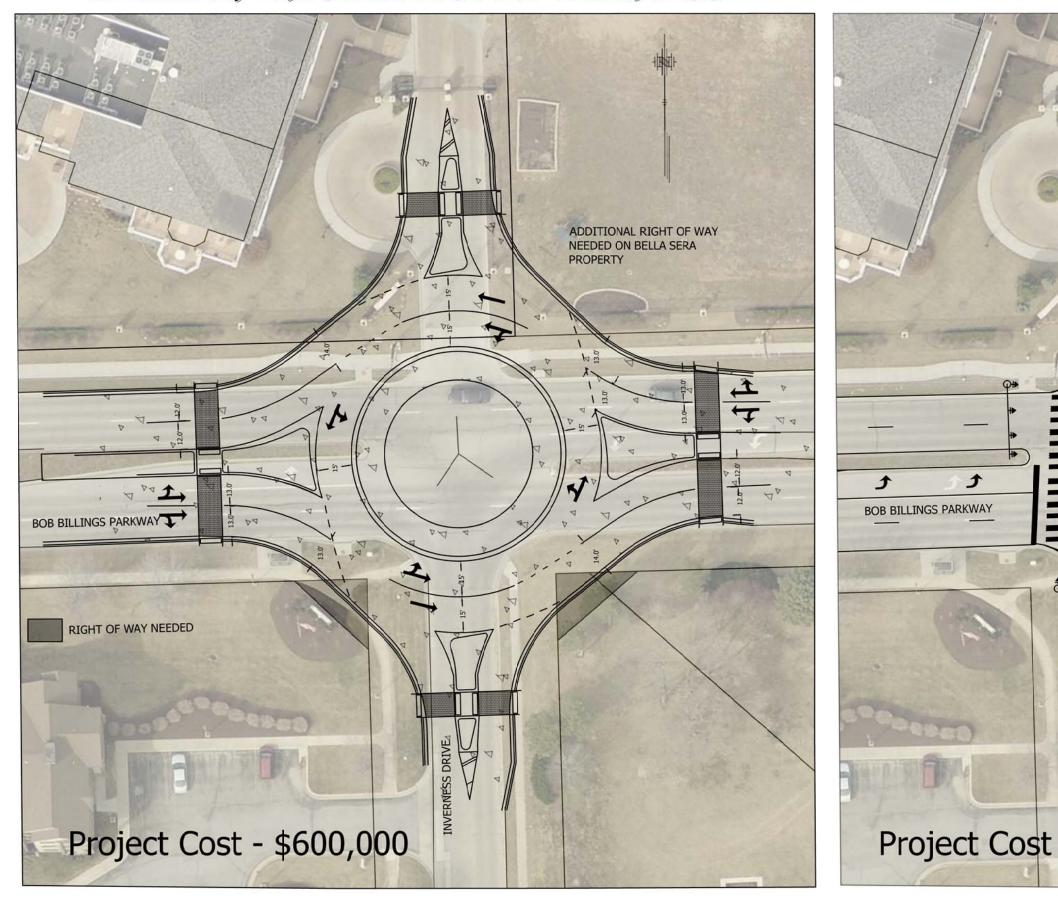
### BOB BILLINGS PARKWAY SIDEWALK INVERNESS DRIVE (SOUTH) TO MONTEREY WAY

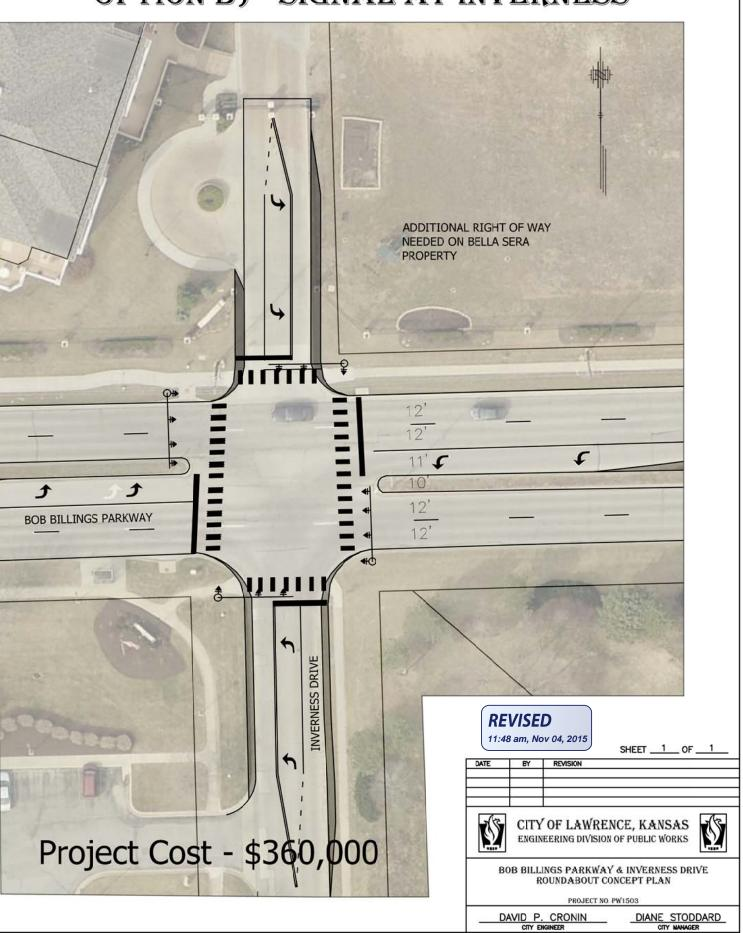


#### BOB BILLINGS PARKWAY & INVERNESS DRIVE

#### OPTION A) - ROUNDABOUT AT INVERNESS

#### OPTION B) - SIGNAL AT INVERNESS



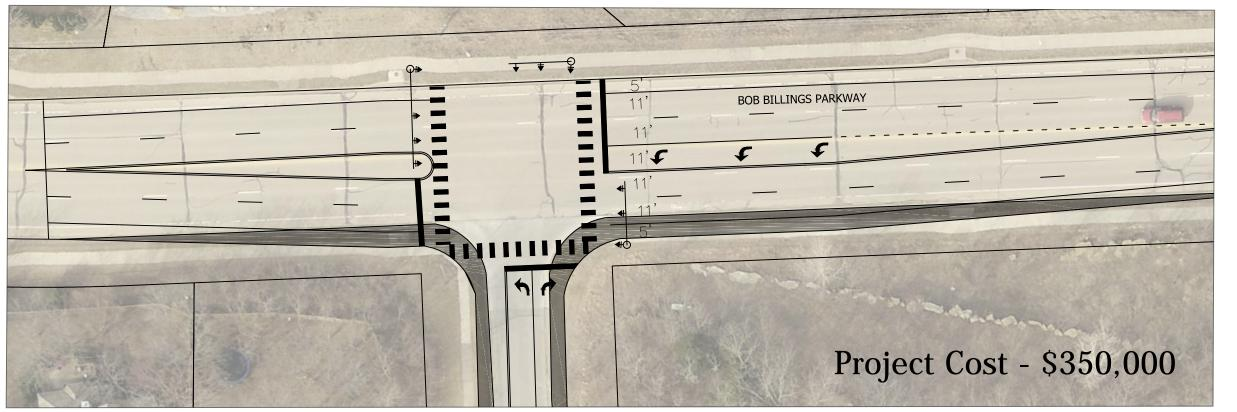


#### BOB BILLINGS PARKWAY & BOBWHITE DRIVE

#### RECOMMENDED - PEDESTRIAN HYBRID BEACON EAST OF BOB WHITE



#### ALTERNATE - SIGNAL AT BOB BILLINGS PARKWAY & BOBWHITE DRIVE



	<b>REVISED</b> 11:48 am, Nov 04, 2015						
				SHEET1 OF1_	_		
DATE		BY	REVISION				
	-						
K	CITY OF LAWRENCE, KANSAS ENGINEERING DIVISION OF PUBLIC WORKS						
	BOB BILLINGS PARKWAY & BOBWHITE DRIVE						