

# **MEMORANDUM**

FROM: Paul Werner

TO: Scott McCullough, Sandra Day
RE: Alvamar – Phasing - revised

DATE: May 4, 2016

# This is a tentative schedule of events we are foreseeing on the Alvamar Property.

## **Milestones:**

- o Upon Approval of the Preliminary Development Plan
  - Acquire permit and begin renovation of existing clubhouse, located at 1809 Crossgate Drive, Proposed Lot 1.
- **Output** Upon Approval of Development Plan(s):
  - Move in earth moving equipment per Access Plan outlined later in this memo and begin grading for Birdie Way
  - Complete Street to an all-weather access road prior to building permits being issued for Lots 2A, 2B, and 3. This excludes building permits related to the clubhouse located at 1809 Crossgate Drive, proposed Lot 1.
    - All-weather road provided by AB-3/gravel base, capable of supporting construction vehicles and emergency vehicles.
- Upon Completion of All-Weather Access Road
  - Acquire permits and begin construction of structures on Lot 2A; 2B to follow at a later date.
  - Acquire permits and begin construction of structures on Lot
- o Fall 2016:
- Complete renovation of existing clubhouse
- Tear down existing cart barn and public clubhouse
- Begin construction on new pools and amenities
- o Spring 2017:
  - Complete Birdie Way to City standards



- Complete construction of new structures
  - Note: No new structures to be occupied until Birdie Way is complete

# **Details:**

# Existing Clubhouse

Renovation of the existing clubhouse will begin immediately upon receiving approval of the Preliminary Development Plan and an approved building permit.

It is critical that this renovation be completed as soon as possible, ideally early fall, in order to complete the pool amenity package by April of 2017.

## Development Plans

Upon approval of the revised Preliminary Development Plan, the owner of Alvamar will begin construction of the new Birdie Way. Birdie Way will connect Bob Billings Parkway to the existing private Crossgate Drive, to the north of the clubhouse.

A Final Plat, Public Improvement Plans, and a detailed Grading Plan will be provided. All erosion and sediment control measures will be completed at the very beginning of the project. This includes detention basins which may act as sediment basins. These basins will be cleaned out during the final phase of construction.

In order to generate the fill needed to build Birdie Way, and to gain access to its location, earthwork will begin on the multi-family buildings' pad sites along Crossgate Drive. Construction of buildings will not be permitted until the all-weather access road is installed and related construction traffic can be directed to use the access road. In addition, the installation of a pond to the west of Crossgate will be required for fill, as well as for future stormwater management of the development. Due to the timing of this construction, excavation equipment will be delivered to the site from Crossgate Drive, north of Clinton Parkway. This equipment can be delivered to the site at a convenient time, such as, avoiding traffic generated by Bishop Seabury. Once this equipment is delivered it will remain on site during the mass grading efforts. After this equipment is delivered, the only construction vehicles that will be required to come and go from the site will be for the construction workers.

During the mass grading for Birdie Way, signs will be posted at the Crossgate Drive entrance at Bob Billings Parkway, directing any construction deliveries to use Crossgate Drive, north of Clinton Parkway.

Related applications to be provided:



- 1. Final Plat
- 2. Public Improvement Plan
- 3. Preliminary and Final Development Plan Approval
- 4. A KDHE approved Notice of Intent (NOI) and corresponding SWP3 will be provided prior to construction.
- 5. Grading plans will be provided on FDP's, as well as other PIP's as needed.
- 6. The engineers will determine if additional permits are required for the detention ponds.

# Construction of the 'Amenity package'

This construction would include the structures shown on Lot 3.

## Construction of the Multi-Family buildings

This would include the structures shown on Lot 2A and 2B.

The goal is to have the construction on Lots 2A and 3 completed for opening in spring of 2017, including Birdie Way.

#### Access Plan

Rough grading of Birdie Way, south of 15<sup>th</sup> street, will begin as soon as possible upon approval of the Preliminary Development Plan, recording of the Final Plat, and approval and guarantee of the public improvement plans by the City.

Until the new, all-weather access road can be utilized, construction traffic will be forced to use Crossgate Drive north of Clinton Parkway by barricading access from using Bob Billings Parkway via signs and a barricade placed south of the Ogden property. Construction traffic shall be limited to that required to construct the all-weather access road. Construction traffic, exceeding large pick-up trucks, will be coordinated around school traffic at Bishop Seabury.

Access from Bob Billings Parkway to the south will be blocked prior to transporting any earth moving equipment to the site to begin construction of the all-weather access road. There will be a gate, per the approval of the City Fire Marshal, installed south of 1522 Crossgate Drive (Ogden Residence). There will also be signs stating "No Access to Alvamar" posted at Crossgate Drive and Bob Billings Parkway.

The finishing of the Birdie Way should be able to be completed during a time when large construction vehicles will not be required on site very often. Birdie Way will be completed prior to issuance of a Certificate of Occupancy for any building or structure, excluding the clubhouse, located at 1809 Crossgate Drive, within the development.



After completion of the all-weather access road and permits are issued for the construction of the new facilities for Lots 2A, 2B, and 3, all patron access to Alvamar will be on Crossgate Drive north of Clinton Parkway. Construction traffic for constructing the new structures on Lots 2A, 2B, and 3 shall use the new all-weather access road from Bob Billings Parkway with the intention of separating club patron traffic from construction traffic. Construction traffic shall include all delivery vehicles, contractor and subcontractor vehicles, cement trucks, etc.

#### **Phase1: Initialization of Construction**

- 1. Earth Moving Equipment delivered to site via Crossgate Drive/Clinton Parkway.
- 2. All erosion and sediment control measures need to be completed at the very beginning of the project. This includes detention basins which may act as sediment basins. These basins will need to be cleaned out during the final phase of construction.
- 3. Access closed to Crossgate Drive south of Ogden Property, 1522 Crossgate Drive.
- 4. Signage added to Bob Billings Parkway for notice of Street Closed. Use Clinton Parkway access.
- 5. Coordinate with Bishop Seabury and neighbors on moving in equipment.
- 6. Begin rough grading.

## Phase 2: All- Weather Surface for Birdie Way

- 1. Complete construction of all-weather surface, acceptable to Fire Department's code standards, prior to issuance of a building permit for Lots 2a, 2b, or 3.
- 2. Regular residential and patron access to Alvamar restricted to south leg of Crossgate Drive from Clinton Parkway.
- 3. All construction access for Lots 2a, 2b and 3 shall be restricted to all-weather access road.
- 4. All residents north of the Ogden Residence to Bob Billings Parkway, shall be restricted to the existing north (private street) leg of Crossgate Drive.

# Phase 3: Completion of new Street construction prior to issuance of Certificates of Occupancy.

- 1. Complete Street to city Standards including sidewalks on both sides of Street.
- 2. Complete Street prior to issuance of any certificates of occupancy.
- 3. Complete connection to the north leg of Crossgate Drive.

## Signage

The developer will provide detailed signage and specific language directing traffic and indicating street closures to the City for approval by the Public Works



Director. Signage will direct contractors and Alvamar patrons to access as appropriate. Additionally, the developer will install construction fencing south of 1522 Crossgate Drive (Ogden residence) prior to grading of the site.

Signage and strict conversations with subcontractors and suppliers will be provided to deter all construction traffic from using Crossgate Drive south of Bob Billings Parkway.

See attached signage map

#### Ponds

More details about other activity on the course will be provided once the drainage study(ies) have been analyzed.

All erosion and sediment control measures will be completed at the very beginning of the project. This includes detention basins which may act as sediment basins. These basins will need to be cleaned out during the final phase of construction.

#### Golf Course

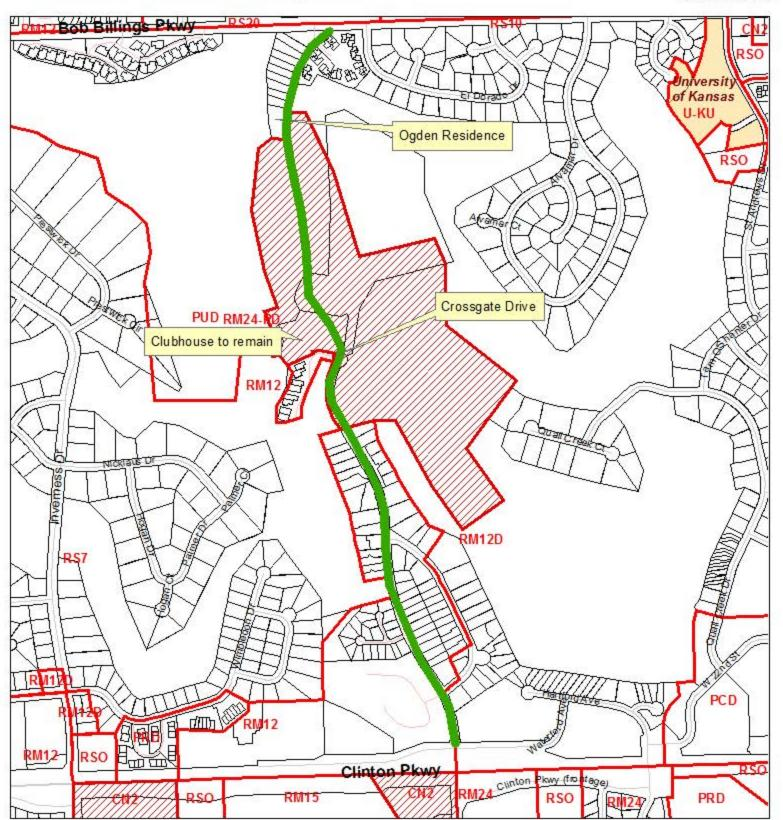
The course will be reconfigured to play as 27 holes. The development team is pursuing proposals and analysis from several golf course architects to determine the final layout and design of the course(s).

It is the developer's intent to keep all or some of the golf course open and operational during construction.

DISCLAMER NOTICE

OBSCLAMMEN NOTHING ITS IN without warranty or any regressmission of socuracy, timeliness or completeness. The burden for determining accuracy, completeness, timeliness, merchantability and fitness for or the appropriateness for use rests solely on the requester. The City of Learence makes no warrantee, express or implied, as to the use of the map. There are no implied warrantee of merchantability or fitness for a gardicular purpose. The requester acknowledges and accepts the limitations of the map, including the fact that the map is dynamic and is in a constant state of maintenance, correction and update.

Date: 2/16/2016



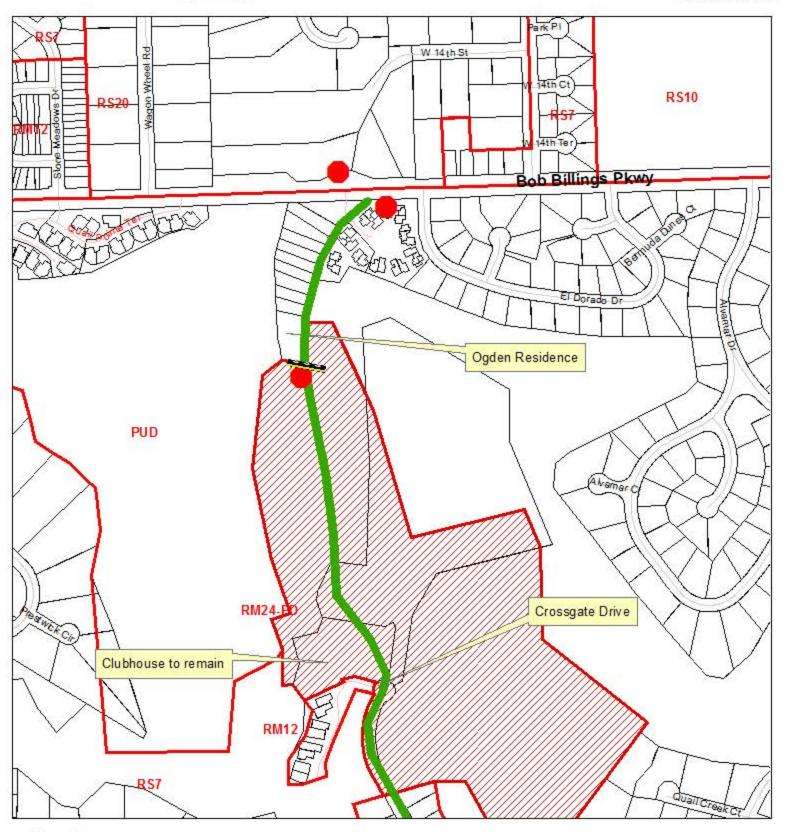
### Phase 1

- 1. Earth Moving equipment delivered to site via Crossgate Drive/Clinton Parkway.
- 2. Construction of sediment basis and installation of all erosion control measures.
- 3. Access closed to Crossgate Drive south of Ogden Residence, 1522 Crossgate Drive.
- 4. Signage added to Boob Billings Parkway, Street closed. Use Clinton Parkway access.

DISCLAMER NOTICE

OBSCLAMMEN NOTHING ITS BY without warranty or any representation of socuracy, timeliness or completeness. The burden for determining accuracy, completeness, timeliness, merchantability and fitness for or the appropriateness for use rests solely on the requester. The City of Lawrence makes no warranties, express or implied, as to the use of the map. There are no implied warranties of merchantability or fitness for a gardicular purpose. The requester action added a coegis the limitations of the map, including the fact that the map is dynamic and is in a constant state of maintenance, correction and update.

Date: 2/17/2016

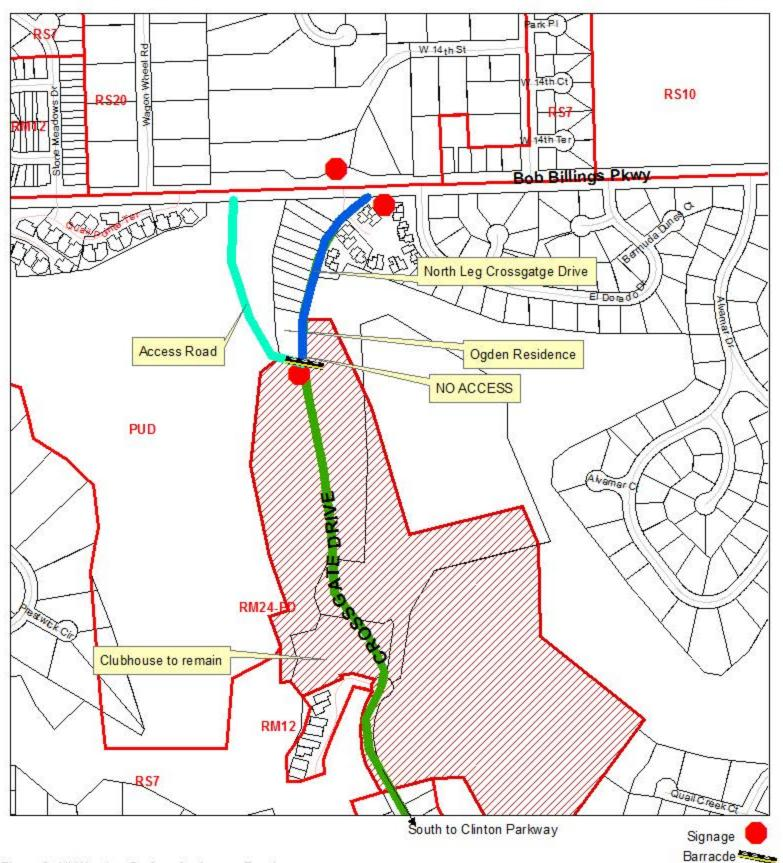




DISCLAMER NOTICE

The map is provided "as is" without warranty or any representation of accuracy, timeliness or completeness. The burden for other map is provided the set of the map is provided the map. There are no implied warrantes of the map. There are no implied warrantes of merchantability or fitness for a gerifular purpose. The requester addresses and accepts the limitations of the map, including the fact that the map is dynamic and is in a constant state of merchantes, correction and update.

Date: 2/17/2016



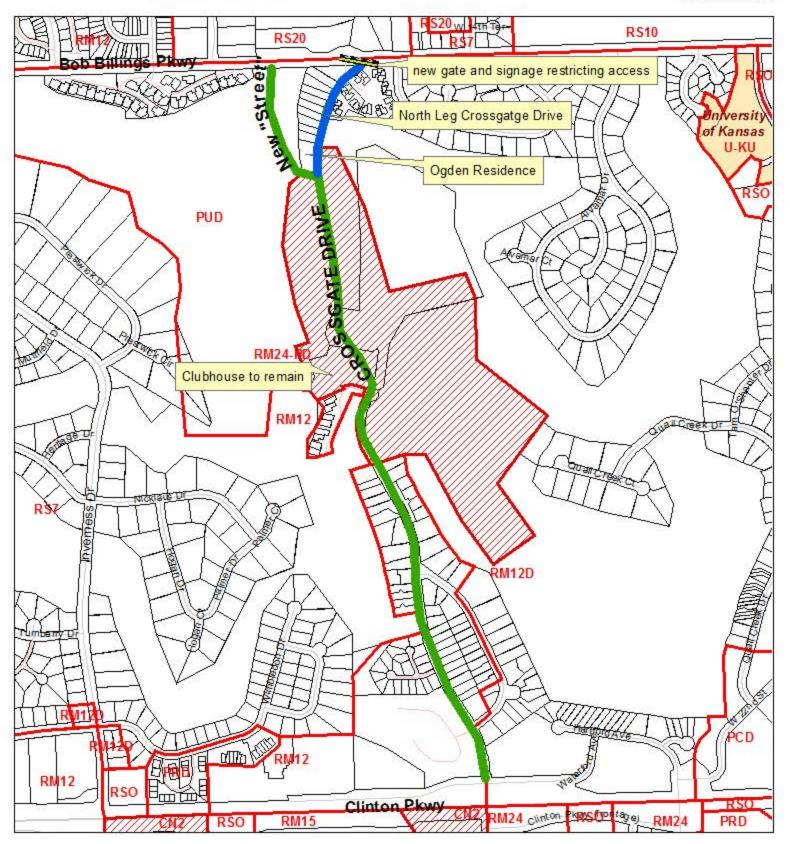
Phase 2: All-Weather Surface for Access Road

- 1. Complete construction of all-weather surface access road prior to issuance of a building permit for Lots 2A, 2B or 3.
- 2. Regular residential and patron access to Alvamar shall be restricted to the south leg of Crossgate Drive from Clinton Parkway.
- 3. All construction access for lots 2A, 2B and 3 shall be restricted to the all-weather access road (new "Street").
- 4. All residents north of the Ogden residence to Bob Billings Parkway, shall be restricted to the existing north leg of Crossgate Drive.

DISCLAMER NOTICE

The map is provided "as at "without warranty or any representation of accuracy, timeliness or completeness. The burden for determining accuracy, completeness, timeliness, merchantability and fitness for or the appropriateness for use rests solely on the requester. The City of Learence makes no warranties, express or implied, as to the use of the map. There are no implied warranties of merchantability or fitness for a gardicular guippose. The requester acknowledges are accepts the limitations of the map, including the fact that the map is dynamic and is in a constant state of maintainance, correction and update.

Date: 2/17/2016



Phase 3: Completion of new "Street"

1. Complete new "Street" to City Standards including sidewalks on both sides of street.

Complete street prior to issuance of any certificates of occupancy.
 Complete connection to the north leg of Crossgate Drive.

