

Steering Committee Meeting No. 1

Lawrence Loop - 7th Street to Constant Park

November 9, 2023



- 2. Goals & Objectives
- 3. Schedule & Process
- 4. History & Background
- 5. Session:
 - CC- Alignments
 - UI Art, Culture, Aesthetics
 - > RAISE Grant
- 6. Roundtable Discussion
- 7. Next Steps





Introductions

- Staff Advisory Team
- Consultant Team
- Steering Committee





Goals & Objectives

Lawrence Loop Steering Committee



Phase 1 - Community Engagement + Concept Design = RAISE grant

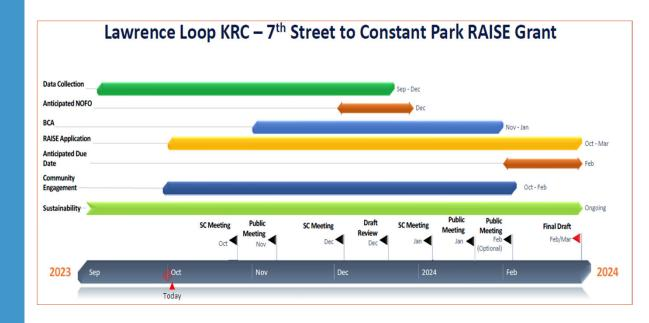
Phase 2 - *Final Design

Phase 3 - *Build



Schedule & Process

Lawrence Loop Steering Committee



"The day you plant the seed is not the day you eat the fruit".



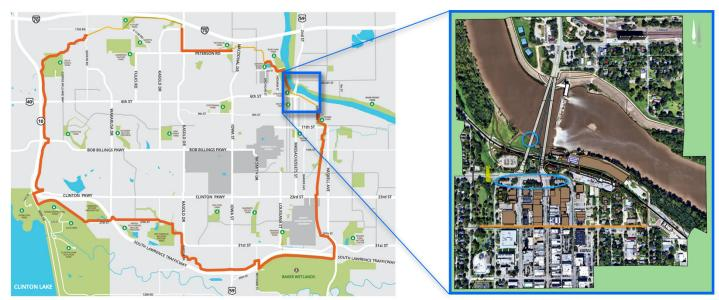
Objectives & Process Feedback

Lawrence Loop Steering Committee





We invite and welcome all community members to collaborate and innovate with us. Through strong and equitable engagement with our community, we share and receive information about important city services and community life.



LAWRENCE LOOP TRAIL MAP

EXPLORATION AREA MAP

THERE IS A LOT GOING ON HERE :)

KAW RIVER - In'zhúje'waxóbe - DOWNTOWN - EAST LAWRENCE - NORTH LAWRENCE - WEST LAWRENCE - PINKNEY
FIRST NATIONS HISTORY - ROBINSON PARK - BOWERSOCK DAM - BURCHAM PARK - LEVY TRAILS - FREE STATE HISTORY
SUNRISES AND MOONRISES - RECREATION - CITY HALL - THE PROMENADE - THE BOATHOUSE - HIGHWAYS
BRIDGES - RAILROAD - THE SANTA FE DEPOT - ABE & JAKES - PUBLIC LIBRARY AND POOLS - WATSON PARK
THE ELDRIDGE - WONDERFUL LOCAL SHOPS AND RESTAURANTS - LEVY TRAILS - AND SO MUCH MORE ...





COMMUNITY VOICES ARE SAYING...

CONNECT NORTH LAWRENCE - PROMOTE RIVER PLACES AND ACTIVITIES - CELEBRATE THE ARRIVAL TO DOWNTOWN - ECOLOGY IS IMPORTANT - WE JUST WANT TO WALK TO THE RIVER AND FISH - LOOP

THE LOOP - CONNECT DOWNTOWN TO THE RIVER - CREATE LAND-MARKS THAT ARE BEAUTIFUL AND MEANINGFUL - FUEL ECONOMIC DEVELOPMENT

CREATE LAND-MARKS THAT ARE BEAUTIFUL AND MEANINGFUL - FUEL ECONOMIC DEVELOPMENT

CREATE LAND-MARKS THAT ARE BEAUTIFUL AND FIRE PLATING AND PROFESSIONAL MOVEMENTS AND PROFESSIONAL MOVEMENTS AND PROFESSIONAL MOVEMENTS AND PROFESSIONAL MOVEMENTS.

GREET VISITORS WITH A WELCOMING AND POSITIVELY EXPERIENCE - BUILD SAFE PATHWAYS - WEAVE AN ELEGANT FLOW OF BIKE AND PEDESTRIAN MOVEMENTS AND PAUSES - PLACES TELL OUR STORIES AND REFLECT OUR HISTORY

THOUGHT PROVOKING AND MORE - BAKE ART & AESTHETICS INTO THIS PROJECT INCLUDE OUR FIRST NATIONS VOICES - RESOLVE THE DEAD-ENDED PROMENADE ...





PRELIMINARY

EXPLORING NEXT STEP QUESTIONS...

HOW DO WE COMPLETE THE LAWRENCE LOOP IN AN AREA WITH SIGNIFICANT PHYSICAL BARRIERS? HOW DO WE CREATE CONNECTEDNESS TO THE KAW RIVER? HOW DO WE DEMONSTRATE UNMISTAKABLE IDENTITY WITH THE PLACES AND THINGS WE CREATE?



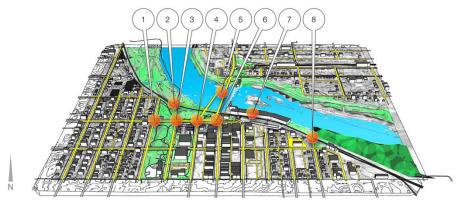


PRELIMINARY

GUIDING PRINCIPLES MIGHT INCLUDE...

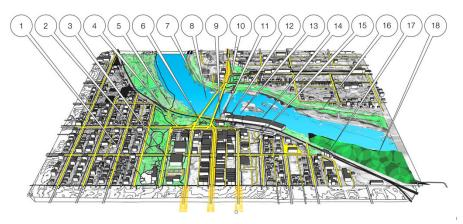
OPTIMIZE LOOP EXPERIENCE AND FLOW - PROVIDING PLACES FOR STILLNESS / CONGREGATION BAKE-IN ART & AESTHETICS - FORMS, TEXTURES, COLORS, PROSPECT & DISCOVERY, STORYTELLING RECOGNIZE THE KAW RIVER AS FUNDAMENTAL FOR ALL THESE OPPORTUNITIES





MAJOR CONFLICTS

- 01 6TH AND TENNESSEE ST
- 02 NON SIGNALIZED RAIL CROSSING AT BERCHAM PARK
- 03 6TH AND KENTUCKY ST
- 04 HWY-40-S AND 6TH ST
- 05 BIKE/PED CONSTRAINTS CROSSING BRIDGES
- 06 HWY-40-N AND 6TH ST
- 07 RIVERFRONT MALL / OPACITY AND PROMENADE DEAD-END
- 08 RAIL CROSSING AT NEW YORK ST



MAJOR ELEMENTS

- 01 AQUATIC CENTER
- 02 WATSON PARK
- 03 PUBLIC LIBRARY
- 04 RR CROSSING
- **05 LAWRENCE LOOP**
- 06 In'zhúje'waxóbe
- 07 FUTURE PARK
- 08 BIKE PED BRIDGE
- 09 CITY HALL
- 10 NORTH MASS
- 11 LYNCHING MEMORIAL
- 12 BIG STAIRS
- 13 BELOW DAM RECREATION
- 14 PROMENADE

- 15 PULP MASHER (READYMADE SCULPTURE)
- 16 LEVY TRAILS
- 17 SANTA FE STATION (AMTRAK)
- 18 CONSERVATION AREA
- TWIN HIGHWAY BRIDGES (59/40/24)
- DOWNTOWN
- STAN HERD EARTHWORK
- DAM AND TURBINE HOUSES
- LONG VIEWS TO SUN/MOON RISES
- DOWNTOWN NORTH *
- BURCHAM PARK TRAIL
- ABE AND JAKES / RIVER KINGS
- BURROUGHS CREEK TRAIL



MAJOR ELEMENTS AND CONFLICTS MAPS



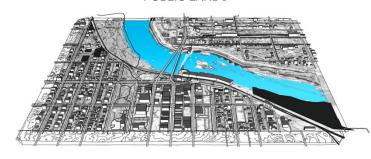
REALIZING BIKE AND PEDESTRIAN INFRASTRUCTURE CONNECTING NEIGHBORHOODS

TRANSPORTATION INFRASTRUCTURE



PROMOTING HEALTHY LIFESTYLES AND ECOSYSTEMS

PUBLIC LANDS



WATER IS LIFE

KAW RIVER



PUBLIC ASSETS MAPS





CULTURE / PEOPLE + MEANINGFUL THINGS + PLACES + RELATIONSHIPS





SUSTAINABILITY / ECOLOGY + ACCESS TO CLEAN WATER + PROTECT HABITAT





INFRASTRUCTURE / LOOP THE LOOP + SAFE CROSSINGS + CONNECTIVITY

ALIGNMENTS





BIRDSEYE VIEW LOOKING NORTH

Kaw River COMMONS
LAWRENCE Kansas

blueBrij

A POWERHOUSE MEADOW PATH

OXBOW LOOKOUT / BIG TURN AND HELIX

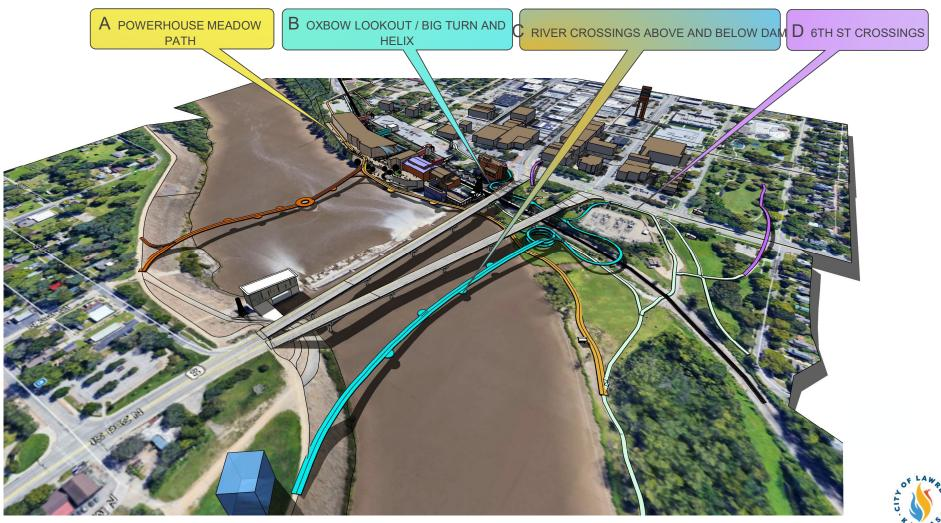
RIVER CROSSINGS ABOVE AND BELOW DAM

6TH ST CROSSINGS





ALIGNMENTS







A Footbridge / Viewpoint Memorial / Rioseca Mines / Asturias, Spain Zon-E Arquitectos / image ImagenSubliminal



B Helix Pathway / EDP / Metropolitan Design Lab



C Clinton Creek Crossing / Burcham Park Trail



D BuroLandschap and De Gregorio Toerisme Limburg



E Sim Park Pedestrian Bridge and Transmission Line / Wichita / PEC / kwED

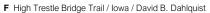






CONNECTING PEOPLE AND PLACES







G Rattlesnake Bridge / Tucson / Simon Donovan



H James D. Pfluger Pedestrian Bridge / Austin / Kinney and Associates



J Keeper of the Plaines Pedestrian Bridges / Wichita KS / Blackbear Bosin / Law Kigdon



K Skydance Pedestrian Bridge / Oklahoma City / S-X-L / MKEC



CONNECTIONS BECOME **DESTINATIONS**







M Liberty Pedestrian Bridge / Greenville / Rosalles + Partners



N Blue Heron Bridge / Wichita / WSP / kwED



O Bob Kerrey Pedestrian Bridge / Omaha-Council Bluffs / HNTB



P Vancouver Land Bridge / Portland / Maya Lin / Johnpaul Jones / Bruce Forster



MERGING CULTURE, ECOLOGY AND INFRASTRUCTURE









R Lynching Memorial Soil Collection / Rev. Verdell Taylor / KS Reflector S In'zhúje'waxóbe / Robinson Park

T Lawrence Loop Trail / Burcham Park







V Historic Pulp Grinder / RiverFront Garage



W Historic Bowersock Dam and Powerhouse / Kaw River



INSPIRATIONAL PLACES ELEVATE COMMUNITY

RAISE GRANT

Key Points from FY 2023 RAISE NOFO (assuming 2024 will be similar)

- Lawrence is defined as rural designated UA that had a population less than 200,000 in the 2010 Census.
- Capital Projects in rural areas minimum is \$1 million, maximum is \$25 million (\$1.5 billion BIL funding), if more only competing for FY 2023 Appropriations Act funding \$800 million.
- Planning projects same minimum and maximum.
- The BIL obligation deadline of Sept 30, 2027 and BIL liquidation deadline of Sept 30, 2032 to ensure efficient delivery of awarded projects.
- Federal cost share may exceed 80% for projects that are rural, or located in an Area of Persistent Poverty (APP).
- USDOT will review Merit Criteria for all applications and will then review Projects Readiness and Economic Analysis only for a subset of projects
 Determined by the Merit Criteria ratings.
- Merit criteria:
 - Safety
 - Environmental Sustainability
 - Quality of Life
 - Mobility And Community Connectivity
 - Economic competitiveness and Opportunity
 - State Of Good Repair
 - Partnership and Collaboration
 - Innovation
- Project Readiness consists of a Technical Capacity, Environmental Risk Assessment, and Financial Completeness Assessment.



Roundtable Discussion

Lawrence Loop Steering Committee



What are we missing? What could we do better? What do you think?





- PHASE 1 RAISE Grant
 - Steering Committee Meeting No. 1
 - Public Meeting No. 1 TBD (November)
 - Steering Committee Meeting No. 2
 - RAISE Grant DRAFT Review
 - Steering Committee Meeting No. 3
 - Public Meeting No. 2
 - RAISE Grant to:
 - ➤ Multi-modal Transportation Commission
 - ➤ City Commission
 - RAISE Grant Submittal TBD (Spring 2024)
- PHASE 2 DESIGN!





Thank You

